

Andreja Susnik (1), Graham Appleby (2), Jose Carlos Rodriguez (3), Peter Dunn (4)

- (1) BGS Space Geodesy Facility, Herstmonceux Castle, UK;
- (2) BGS Honorary Research Associate, SGF;
- (3) Instituto Geografico Nacional, Observatorio de Yebes, Spain;
- (4) Peraton Inc., USA





Natural Environment Research Council



OUTLINE

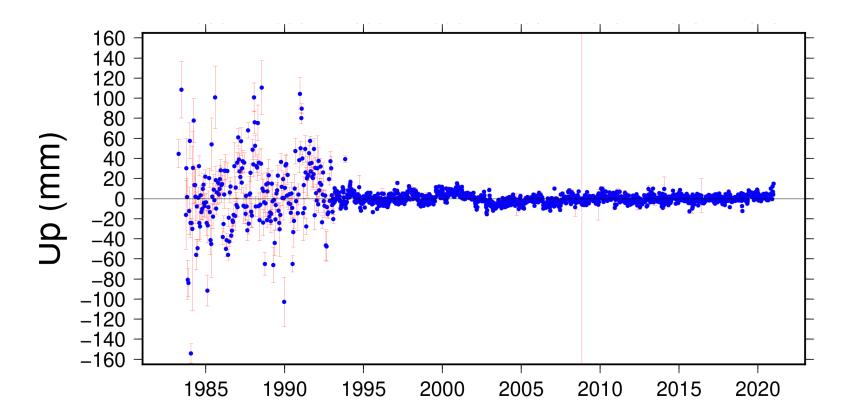
- The Herstmonceux height time series from ITRF2020.
- Some systematic features remain that are non-geophysical.
- We generate our own time series taking account of known instrumental limitations.

In particular, we revisit the impact on data accuracy of the Stanford counters, in use between 1994 and 2007.

• We review our corrected height time series.



HERSTMONCEUX HEIGHT TIME SERIES FROM ITRF2020



BGS

(https://itrf.ign.fr/plots/ITRF2020/slr/plot/7840_13212S001.png)

HERSTMONCEUX HEIGHT TIME SERIES FROM ITRF2020

Given the long timespan of observations 1983-2022, and attention to reducing systematics as much as possible (e.g., single-photons, improving hardware, prolific, etc.;), as well as the ASC strategy of accommodating RB in dynamical solutions.



HERSTMONCEUX HEIGHT TIME SERIES FROM ITRF2020

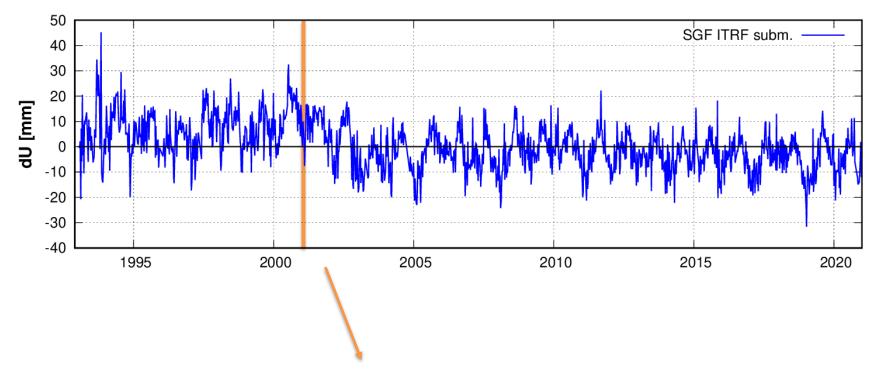
Given the long timespan of observations 1983-2022, and attention to reducing systematics as much as possible (e.g., single-photons, improving hardware, prolific, etc.;), as well as the ASC strategy of accommodating RB in dynamical solutions.



The deduced site coordinates **should be reaching** GGOS goals of mm-accuracy and 0.1mm/y stability. This is clearly not the case for this site, in which we have vested interest.

Of course, for 1983-1992, only the LAGEOS and a 30mm-level event timer could be used. The early data nonetheless is valuable (pre-GPS), but not considered further here.

SUBMISSION FROM SGF AC FOR ITRF2020



Clear problem by the end of 2002, but otherwise less problems than in ITRF2014?

SUBMISSION FROM SGF AC FOR ITRF2020

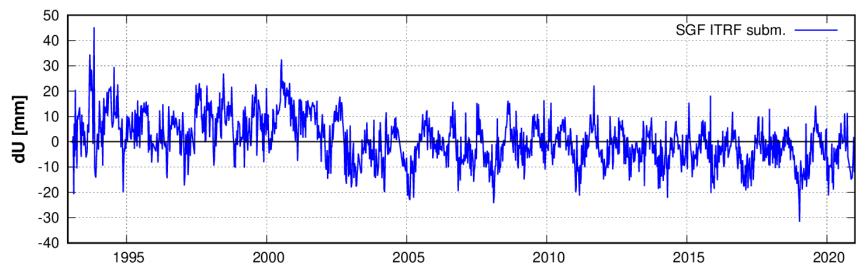
- Seven-day orbital solutions using the two LAGEOS and two Etalon satellites:
 - SATAN code;
 - Updated CoM values from Rodriquez et al, J Geod, 2019;
 - ASC Data Handling File for mean range-bias values



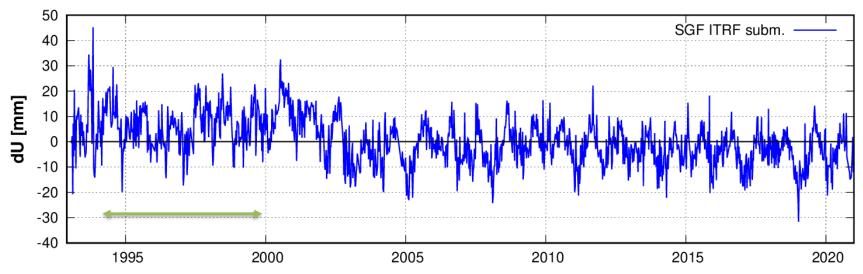
SUBMISSION FROM SGF AC FOR ITRF2020

- Seven-day orbital solutions using the two LAGEOS and two Etalon satellites:
 - SATAN code;
 - Updated CoM values from Rodriquez *et al, J Geod,* 2019;
 - ASC Data Handling File for mean range-bias values
- But the range-dependent errors imposed by the Stanford counters:
 - Were regrettably NOT properly taken into account in these or the previous SSEM solutions;
- Counters were in use 1994-2007 -> Extensive measurements of range-dependent (satellite) plus fixed (calibration) bias.
 - Reported at ILRS Workshop #15 (Gibbs) and in SLRMail 0891, Appleby & Gibbs, Jan 2002.



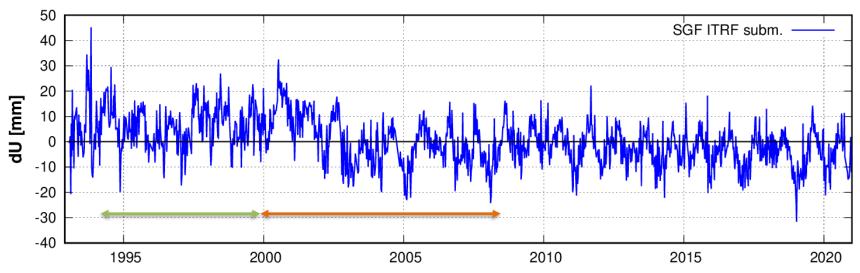






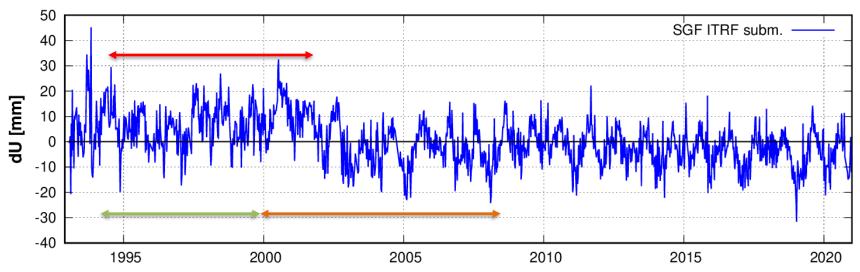
• SR620a -> 1994 – 30/06/1999 has measured characteristics as function of range





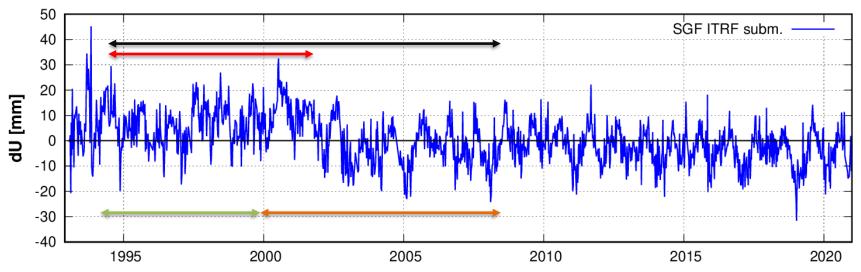
- SR620a -> 1994 30/06/1999 has measured characteristics as function of range
- SR620d -> 01/07/1999 11/02/2007 has minimal range-dependent error





- SR620a -> 1994 30/06/1999 has measured characteristics as function of range
- SR620d -> 01/07/1999 11/02/2007 has minimal range-dependent error
- [SLR-Mail] No. 0891: Removal of systematic bias in Herstmonceux SLR range data





- SR620a -> 1994 30/06/1999 has measured characteristics as function of range
- SR620d -> 01/07/1999 11/02/2007 has minimal range-dependent error
- [SLR-Mail] No. 0891: Removal of systematic bias in Herstmonceux SLR range data

There is an additional fixed bias of 8.5mm for whole period; from close-range (target board) counter error. Will have been removed by solution for RB in the orbit fits + handling file.



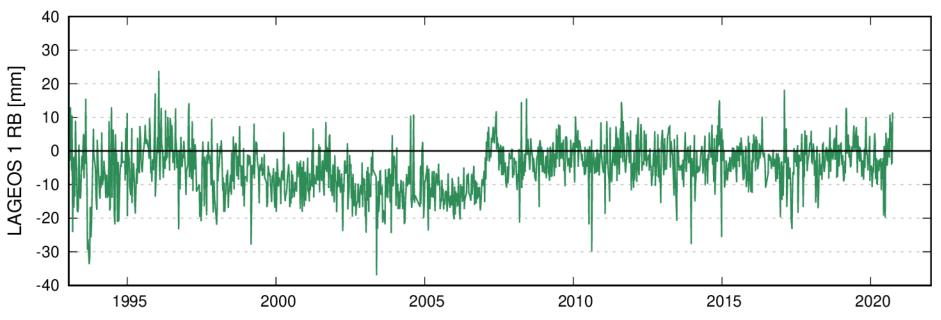
INTERNAL REPROCESSING

To accommodate Stanford systematics:

- SSEM PP type of processing.
- Estimating range-biases for every 7-day arc for Herstmonceux along with station coordinates and Earth Rotation Parameters.
- Application of range-dependent and fixed-value error to normal-point as appropriate.
- Investigating impact on estimated range-biases,
- and on the station height time series.



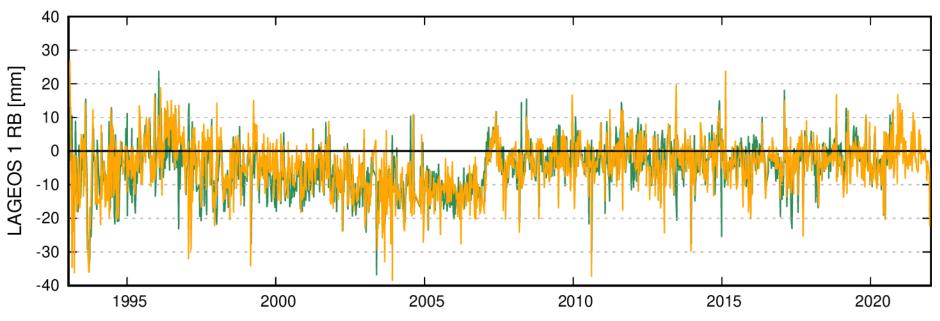
It is interesting to look at the RB results:



• from the SGF solutions for the SSEM Pilot Project



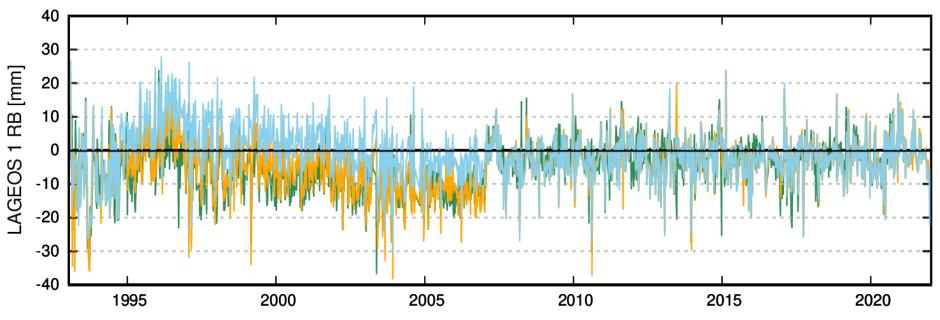
It is interesting to look at the RB results:



- from the SGF solutions for the SSEM Pilot Project
- to solutions following application of the Stanford biases



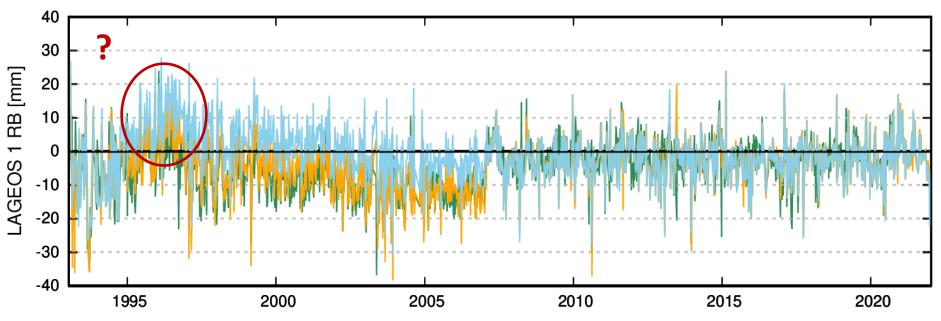
It is interesting to look at the RB results:



- from the SGF solutions for the SSEM Pilot Project
- to solutions following application of the Stanford biases
- and finally to application of Stanford plus the fixed RB, as appropriate.



It is interesting to look at the RB results:

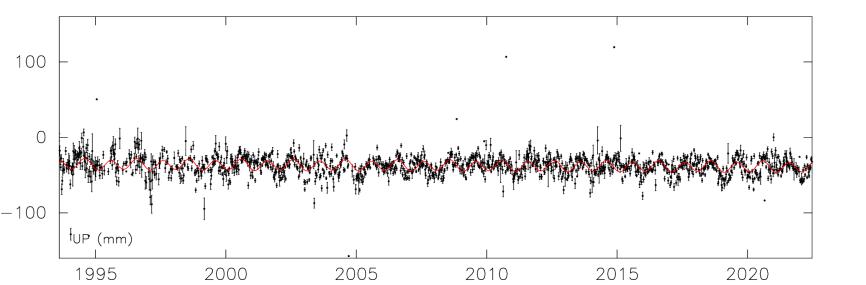


- from the SGF solutions for the SSEM Pilot Project
- to solutions following application of the Stanford biases
- and finally to application of Stanford plus the fixed RB, as appropriate.



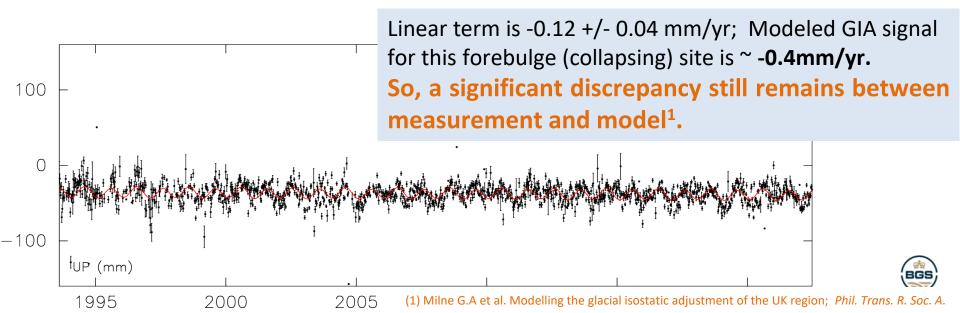
FINALLY – HERL HEIGHT TIME SERIES 1993-2022

- All known corrections applied to each normal point.
- RB solved-for along with reference frame at the expense of some increase in noise, essentially bias-free. Standard errors shown in plot are result of full covariance analysis.
- Outliers excluded from fit based on large STD. error, shown on plot without error bars.
- Annual, semi-annual and linear terms fitted to time series.



FINALLY – HERL HEIGHT TIME SERIES 1993-2022

- All known corrections applied to each normal point.
- RB solved-for along with reference frame at the expense of some increase in noise, essentially bias-free. Standard errors shown in plot are result of full covariance analysis.
- Outliers excluded from fit based on large STD. error, shown on plot without error bars.
- Annual, semi-annual and linear terms fitted to time series.





Thank you

