

UNITED NATIONS GLOBAL GEOSPATIAL INFORMATION MANAGEMENT

SUBCOMMITTEE ON GEODESY

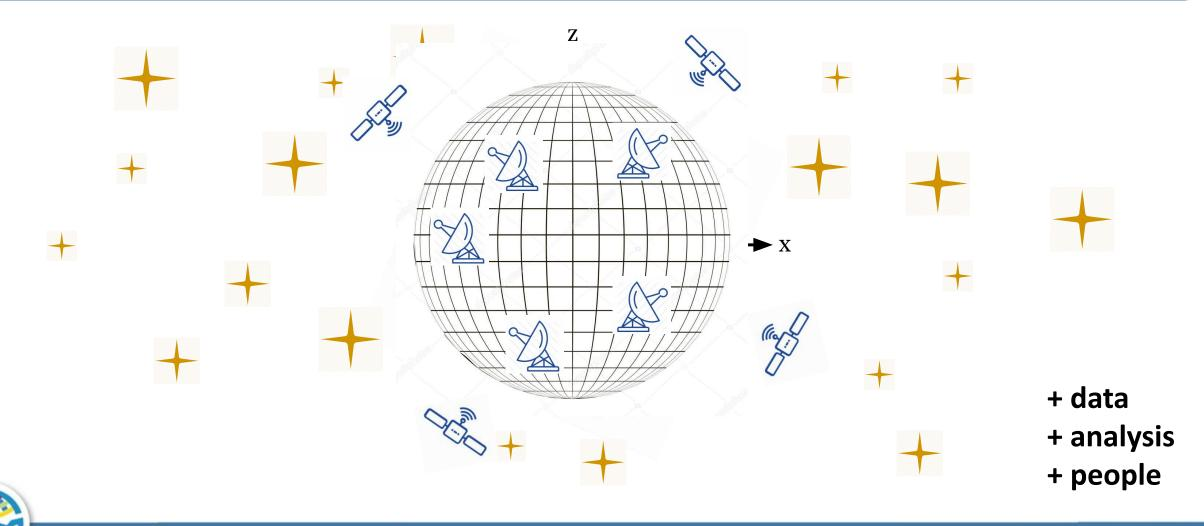
22<sup>nd</sup> International Laser Ranging Workshop

Nicholas Brown Director of National Geodesy, Geoscience Australia Co-Chair UN-GGIM Subcommittee on Geodesy



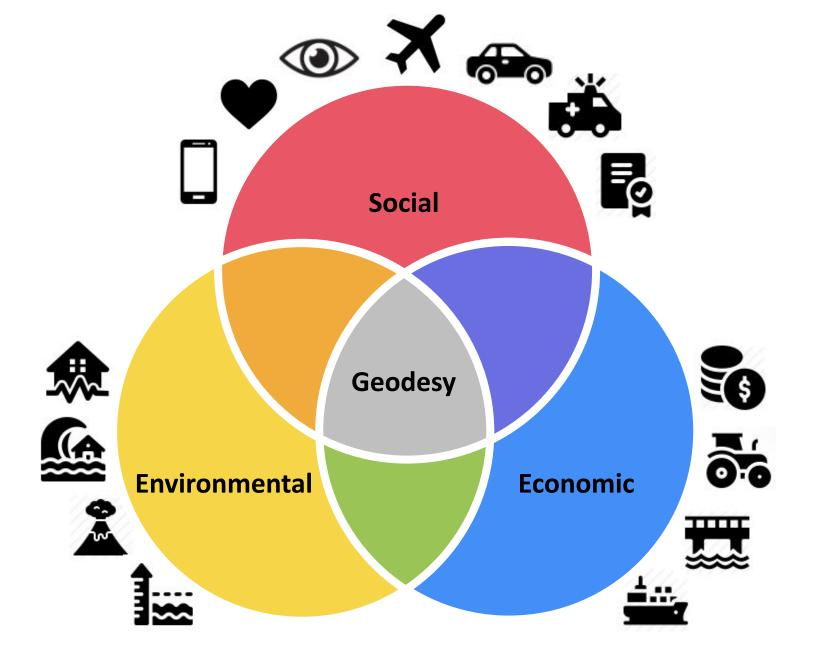


#### Global Geodetic Reference Frame




Subcommittee on

Geodesy

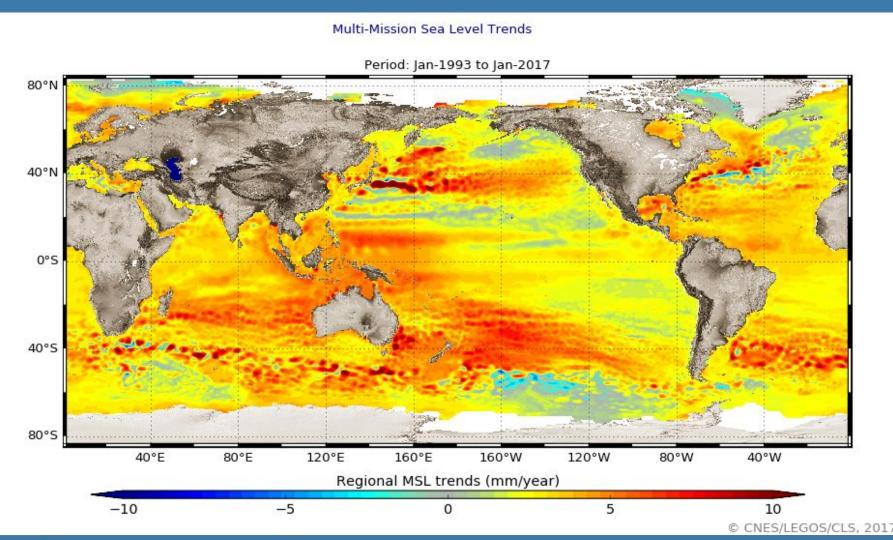




## Our lifestyle is improved by geodesy

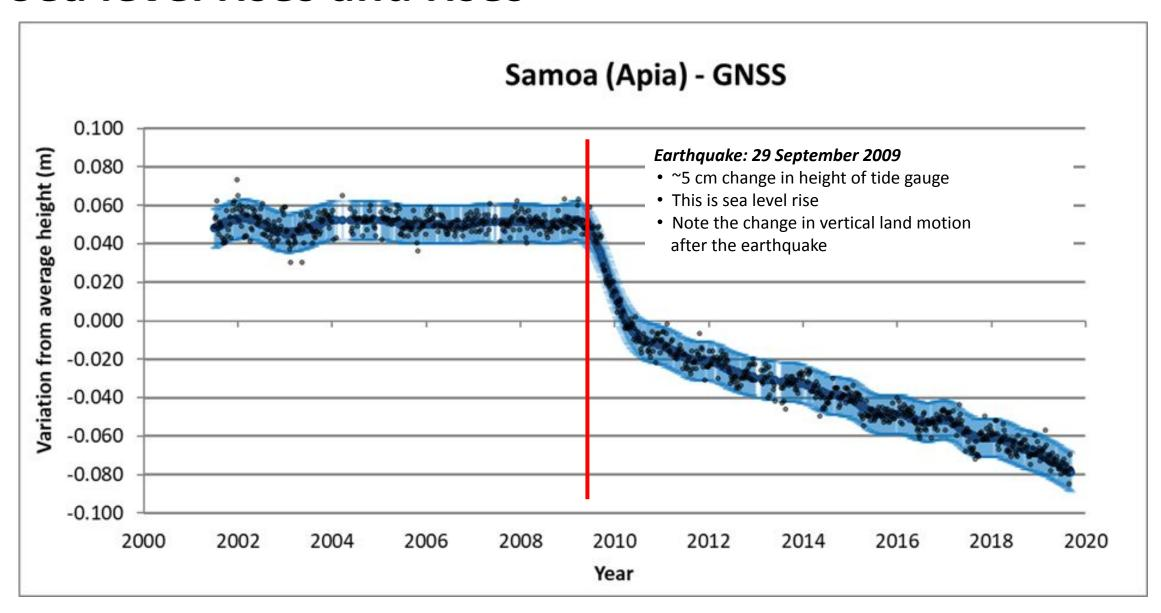


## Safer, more resilient communities need geodesy



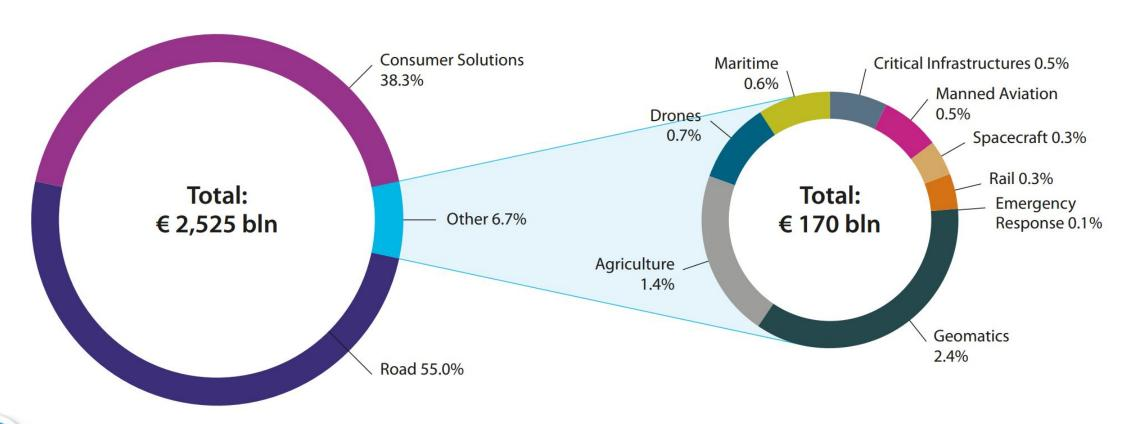
Source: NASA

#### Sea level rises and rises



### Our dependence on geodesy is growing ... fast

#### **Cumulative Revenue 2019-2029 by segment**





Source: GSA Market Report 2019

### **Economic benefits from investment in geodesy**

• The loss of GPS service would average a \$1 billion per-day impact to the United States alone.

 The economic impact to the UK from a loss of GNSS is \$USD 6.7b every 5 days across ten application domains: Road, Rail, Aviation, Maritime, Food, Emergency and Justice Services, Surveying, Location-Based Services (LBS), Other Infrastructure, and Other Applications. June 2019

# **Economic Benefits of the Global Positioning System (GPS)**

Source: <u>NIST, 2019</u>

## Economic impact to the UK of a disruption to GNSS

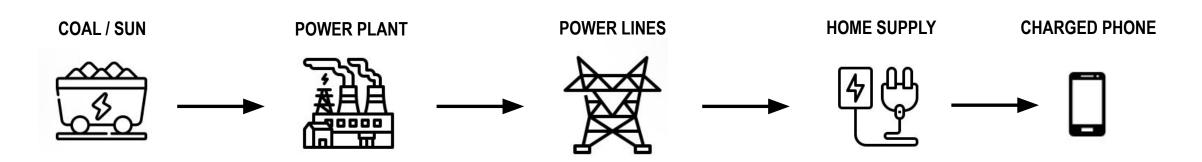
**Showcase Report** 

April 2017



Source: London Economics, 2017

## Sustain the geodesy supply chain



Source	Production	Transmission	Access	Application
GEODETIC INFRASTRUCTURE	IAG SERVICES	INTERNET	SATELLITES  -	LOCATION ENABLED



#### **Global Geodetic Reference Frame**

- Recognising the importance of geodesy, UN General Assembly adopted in 2015 the resolution 'A Global Geodetic Reference Frame for Sustainable Development'.
- The role of the Subcommittee on Geodesy is to implement the resolution, that is, take steps to sustain the Global Geodetic Reference Frame.

United Nations A/RES/69/26



#### **General Assembly**

Distr.: General 11 March 2015

Sixty-ninth session Agenda item 9

#### Resolution adopted by the General Assembly on 26 February 2015

[without reference to a Main Committee (A/69/L.53 and Add.1)]

#### 69/266. A global geodetic reference frame for sustainable development

The General Assembly,

Reaffirming the purposes and principles of the Charter of the United Nations,

Reaffirming also its resolution 54/68 of 6 December 1999, in which it endorsed the resolution entitled "The Space Millennium: Vienna Declaration on Space and Human Development", which included, inter alia, key actions to improve the efficiency and security of transport, search and rescue, geodesy and other activities by promoting the enhancement of, universal access to and compatibility of space-based navigation and positioning systems, including Global

# Addressing the issues

FINAL DRAFT FOR ENDORSEMENT

UNITED NATIONS COMMITTEE OF EXPERTS ON GLOBAL GEOSPATIAL INFORMATION MANAGEMENT

**Subcommittee on Geodesy** 

Version: 29 July 2021 E/C.20/2021/7/Add.2

**Position Paper on Sustaining the Global Geodetic Reference Frame** 

A plan to help achieve the long-term accuracy and accessibility of the Global Geodetic Reference Frame

Strategy and Action Plan to sustain all the elements of the geodesy value chain

FINAL DRAFT FOR ENDORSEMENT

UNITED NATIONS COMMITTEE OF EXPERTS ON GLOBAL GEOSPATIAL INFORMATION MANAGEMENT

**Subcommittee on Geodesy** 

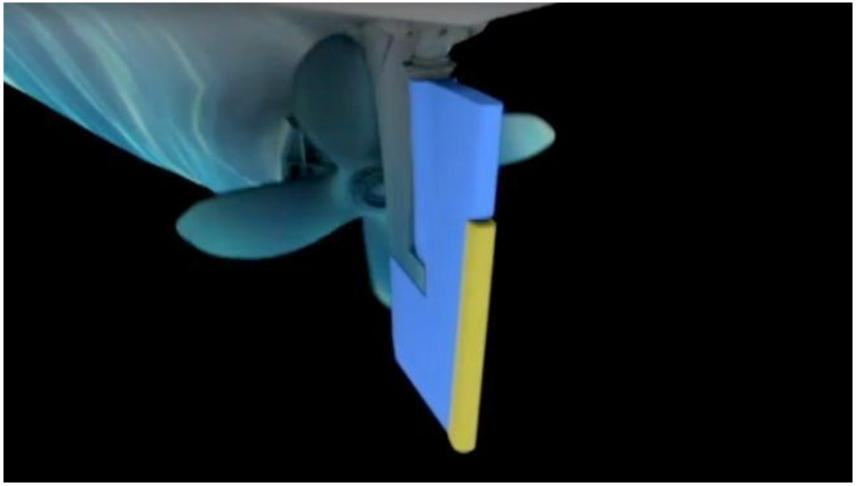
Version: 29 July 2021

E/C.20/2021/7/Add.3

Concept Paper on Establishing a Global Geodetic Centre of Excellence

Dedicated people focussed on improving collaboration and coordination amongst the global geodetic community

# **Be the Trimtab**





Positioning geospatial information to address global challenges