

## Forty-Four Years of LASER Ranging at Haleakala

University of Hawai`i Institute for Astronomy, Maui Division NASA Goddard Space Flight Center Space Geodesy Project


D. O'Gara, C. Foreman, J. Kamibayashi, R. Ratkowski, M.Maberry University of Hawaii IfA, Haleakala Observatories, Maui



### Lunar Laser Ranging (LURE) 1974 - 1990









LURE Observatory (HOLLAS) was built in 1974. The 2-domed building housed the laser beam director in the south dome, and the Multi-Lens receive telescope in the north dome.

Most productive Lunar Ranging years were from 1985-1990.
Principal Investigators during 1974-1990 were Dr. William
Carter, Dr. Sol Cushman and Mr. Lou Macknik.

#### Satellite Laser Ranging 1979 - 2004



With the launch of artificial earth satellites designed for geodetic studies, LURE was modified so the laser transmitter (LunaStat) could be used as a transmit/receive telescope. The Multi-Lens telescope would be used for Lunar Ranging only.



The control computer system at LURE before the 1998 controller upgrade.

This DEC PDP11-73 system was one of the last working DEC systems in the state of Hawaii when decommissioned

#### TLRS-4 2006 - Present

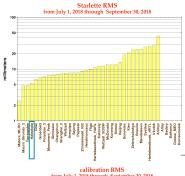


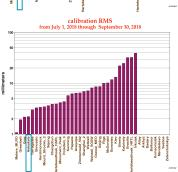
LURE was closed in late 2004 to make room for the Pan-STARRS telescopes. The mothballed TLRS-4 system at Goddard SFC was re-furbished with the latest hardware and software and moved to Maui in September 2006 to a site about 130 meters from the LURE site.

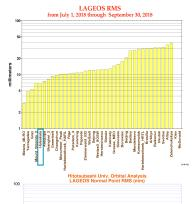
Since the 2006 installation, several system upgrades have been installed which have improved system performance and reliability.

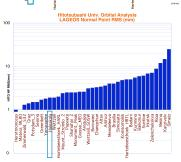


In 2010 the laser "Saturable Absorber" upgrade made laser operations safer and more stable by removing the flowing dye cell from the system. Tuning the laser became a monthly task rather than a daily task. And we no longer had to handle the hazardous MonoChloroBenzene. In 2017 the system time of flight hardware was upgraded to a Cybioms Event Timer, retiring the venerable HP-5370B (in use at Maui since ~1983). In combination these upgrades enable TLRS-4 to produce some of the most precise single-shot measurements in the ILRS. (See the plots below)









# Space Geodesy SLR (SGSLR) Future



Haleakala is selected to be one of the early SGSLR installations, with construction planned to begin in the 2020 timeframe.



The Haleakala SGSLR site will be tied to the VLBI site at Koke'e Park on Kauai (approx. 386 km distant) via multiple high performance GNSS installations located at both sites.

#### **TLRS-4 Operations Crew**



Craig Foreman Laser Tech/ Obs.Foreman



Rob Ratkowski Ranging Safety



wski Jake Kamibayashi afety Elec. Tech



Dan O'Gara Site Manager

t International Workshop on Laser Ranging Canberra ACT, Australia November 5 - 9, 2018

Email: ogara@ifa.hawaii.edu Website: http://www.ifa.hawaii.edu

