# GGOS Global Space Geodesy Networks and the Role of Laser Ranging (Article 13-0103)

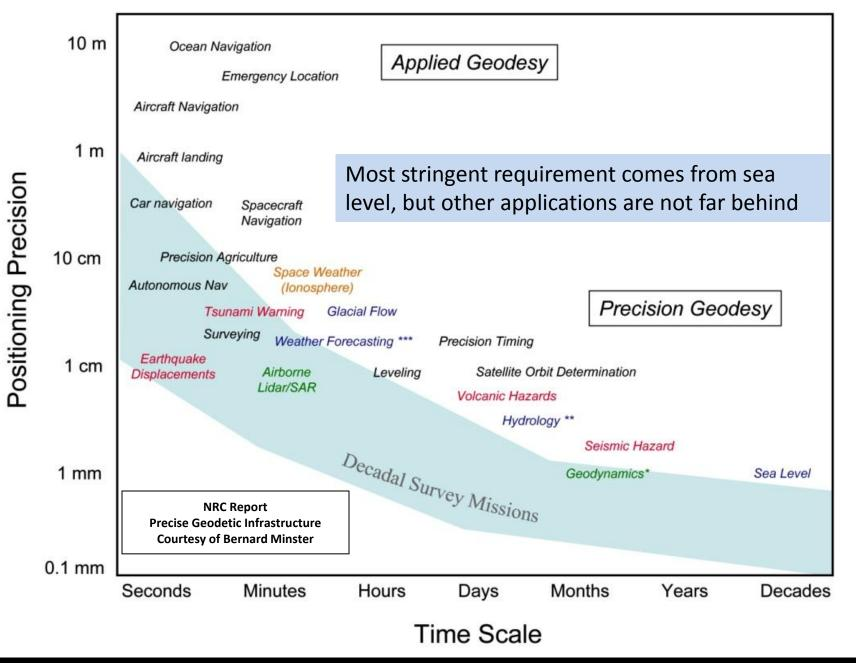
Michael Pearlman<sup>1</sup>, Erricos Pavlis<sup>2</sup>, Carey Noll<sup>3</sup>, Chopo Ma<sup>3</sup>, Scott Wetzel<sup>4</sup>, Graham Appleby<sup>5</sup>, Ruth Neilan<sup>6</sup>

> <sup>1</sup>Harvard-Smithsonian Center for Astrophysics, Cambridge, USA (mpearlman@cfa.harvard.edu, 001 617 4960121)
> <sup>2</sup>University of Maryland Baltimore County, Baltimore, USA
> <sup>3</sup>NASA Goddard Space Flight Center, Greenbelt, USA
> <sup>4</sup>Honeywell Technical Solutions, Inc
> <sup>5</sup>Natural Environment Research Council
> <sup>6</sup>Jet Propulsion Laboratory/Caltech



18<sup>th</sup> International Workshop on Laser Ranging Fujiyoshida, Japan November 11 - 15, 2013





Courtesy of Bernard Minster


http://dels.nas.edu/Report/Precise-Geodetic-Infrastructure-National-Requirements/12954



## Global Geodetic Observing System (GGOS)

- Established by the IAG to integrate the three fundamental areas of geodesy (Earth's shape, gravity field, and rotation), to monitor geodetic parameters and their temporal variations in a global reference frame with a target relative accuracy of 10E-9 or better.
- Provide products & services with the geodetic accuracy necessary to address important geophysical questions and societal needs, and to provide the robustness and continuity of service which will be required of this system in order to meet future needs and make intelligent decisions
- Constituted mainly from the Services (ILRS, IVS, IGS, IDS, and IERS)
- Main focus at the moment is the International Terrestrial Reference Frame







### Global Geodetic Observing System (GGOS)





- Established by the IAG to integrate the three fundamental areas of geodesy (Earth's shape, gravity field, and rotation), to monitor geodetic parameters and their temporal variations in a global reference frame with a target relative accuracy of 10E-9 or better.
- Provide products & services with the geodetic accuracy necessary to address important geophysical questions and societal needs, and to provide the robustness and continuity of service which will be required of this system in order to meet future needs and make intelligent decisions
- Constituted mainly from the Services (ILRS, IVS, IGS, IDS, and IERS)
- Main focus at the moment is the International Terrestrial Reference Frame

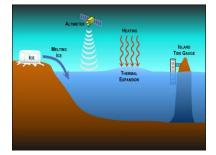




#### **GGOS Reference Frame Requirement**



- Our metric measurements depends on the Reference Fame
- Most stringent requirement from sea level rise:
  - "accuracy of 1 mm, and stability at 0.1 mm/yr"
  - This is a factor 10-20 beyond current capability
- Accessibility: 24 hours/day; worldwide



Users anywhere on the Earth can position their measurements in the reference frame

- Space Segment:
  - LAGEOS, LARES, GNSS, DORIS to define the reference frame
- Ground Segment (Core Sites):
  - <u>Global distributed</u> network of "<u>modern technology</u>", <u>co-located</u> SLR, VLBI, GNSS, DORIS stations locally tied together with <u>accurate site ties</u>
  - Dense network of GNSS ground stations distributes the reference frame globally to the users
  - Co-locate with other measurement techniques including gravity field, tide gauges, leveling, etc.



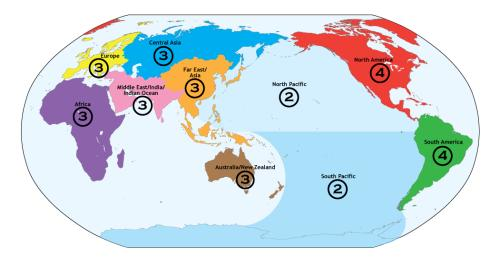
### Simulation Studies to Scope the Network



(impact on the Reference Frame) (Erricos Pavlis)

Simulation studies show:

- ~32 globally distributed, well positioned, new technology, co-location sites will be required to define and maintain the reference frame;
- ~16 of these co-location stations must track GNSS satellites with SLR to calibrate the GNSS orbits which are used to distribute the reference frame.



- Major Challenge
- Will require time, significant resources, and strong international participation



# **Example Fundamental Station**

NASA Goddard Space Flight Center, Greenbelt MD, USA

















Goddard Geophysical and Astronomical Observatory (GGAO) has four techniques on site:

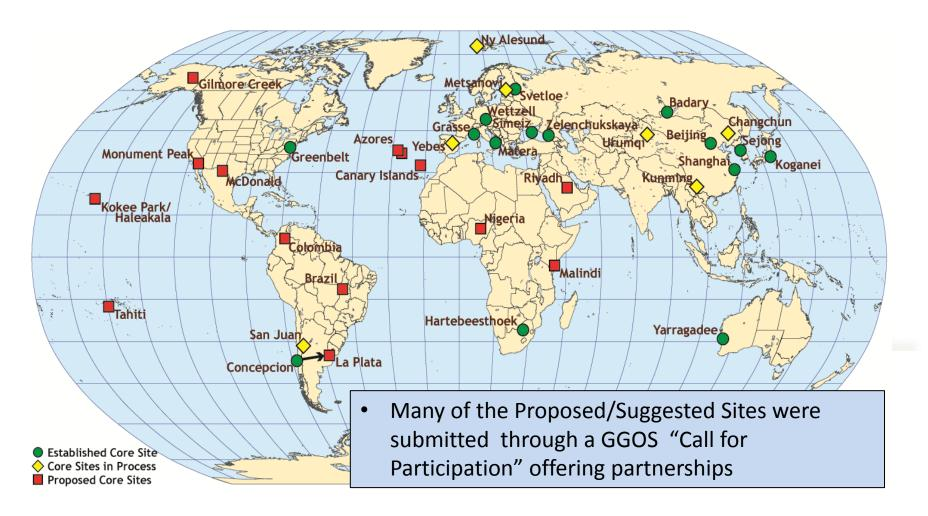
- Legacy SLR, VLBI, GPS, DORIS
- NGSLR
- VLBI2010
- New generation GNSS

18<sup>th</sup> International Workshop on Laser Ranging Fujiyoshida, Japan





## Network of Present, in-Process, and Proposed/Suggested Core Sites






## **GGOS Site Requirements Document**

(http://cddis.gsfc.nasa.gov/docs/GGOS\_SiteReqDoc.pdf)



- Introduction and Justification
  - What is a Fundamental Station?
  - Why do we need the Reference Frame?
  - Why do we need a global network?
  - What is the current situation?
  - What do we need?
- Site Conditions
  - Global consideration for the location
  - Geology
  - Site area
  - Weather and sky conditions
  - Radio frequency and optical Interference
  - Horizon conditions
  - Air traffic and aircraft Protection
  - Communications
  - Land ownership
  - Local ground geodetic networks
  - Site Accessibility
  - Local infrastructure and accommodations
  - Electric power
  - Site security and safety
  - Local commitment






### Activities Underway in South America



- Discussions underway with:
  - Colombia: Instituto Geográfico Agustín Codazzi (IGAC)
  - Brazil: National Institute For Space Research (INPE)
- TIGO to move from Concepción to La Plata
- San Juan (NAOC):
  - Planning 40m VLBI2010 compatible system in 2015



November 11 - 15, 2013

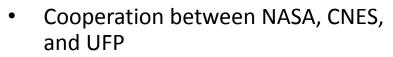




18<sup>th</sup> International JUCKSnop on Laser Ranging Fujiyoshida, Japan



#### **Core Site Location Under Consideration French Polynesia** International Laser Ranging Service



- SLR: ٠
  - MOBLAS-8 operational since 1997
  - Co-located GNSS and DORIS
- VLBI:
  - Discussions underway





18<sup>th</sup> International Workshop on Lase Fujiyoshida, Japan

Proposed future VLBI site in Vaikaot







- Discussions initiated with the Italian Space Agency (ASI) for a partnership site
- GGOS CfP site offered in Toro, Nigeria





November 11 - 15, 2013

18<sup>th</sup> International Workshop on Laser Nam Fujiyoshida, Japan







- If we do achieve the full complement of core sites in the right places, it will take a long time;
- Even if we have sufficient resources, its very unlikely that we will find the full compliment of ideal sites; Some sites will have less than ideal conditions;
- Aside from core sites we will always need co-location sites (2 techniques or more) to help link the techniques and enhance global coverage
- We expect a mix of new technology and legacy sites for a long time (maybe forever)
- Data products will depend on this mix of sites and technology indefinitely





# Current Situation with SLR



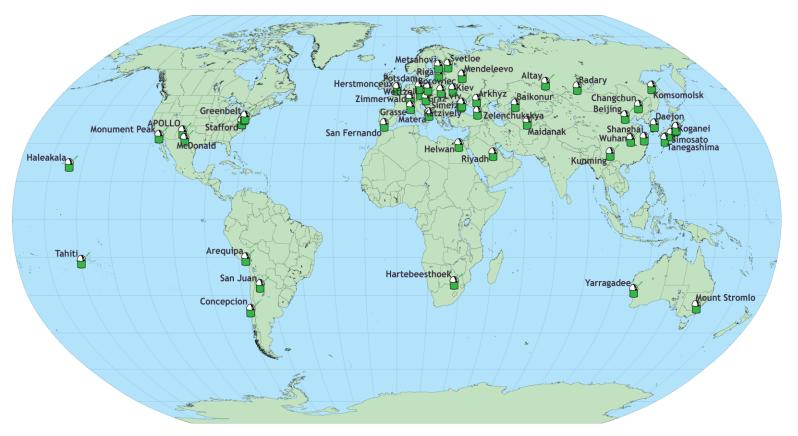
- Giant steps improvements:
  - High repetition system are populating NP's faster enhancing satellite pass interleaving
  - Narrow pulse widths are reducing rms
  - Near mm precision being demonstrated
  - Addition of LARES to the Reference Frame constellation
  - Improved arrays on GNSS and synchronous satellites
  - Improved data yield and daytime ranging to GNSS and synchronous satellites
  - Improved onsite data preprocessing
  - Increased automation for improved temporal coverage
  - Improved analysis and modeling are improving
  - New groups/new sites joining the network

But there are still major challenges even in our current mode of operation



# **ILRS** Network



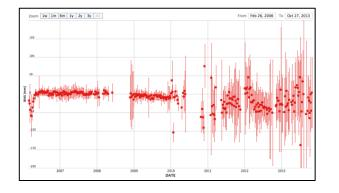


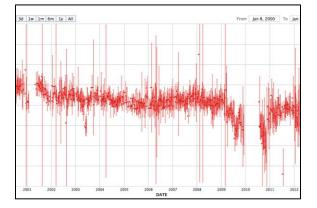
- Large gaps in geographic coverage
- Mix of legacy and new technologies
- Location issues (weather, ground stability, etc.)
- Operational issues

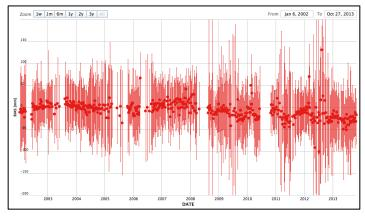


### **Examples of Unstable Performance**









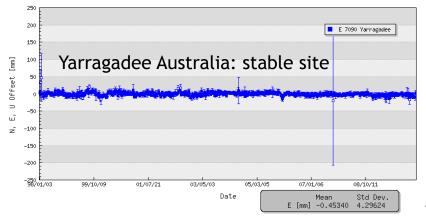
- System biases are corrupting our data products
- Some data and even some stations must be discarded
- Some are engineering and operational issues
- Some are lack of properly reporting systems changes



#### Examples of Local Site Stability (time history of GPS)

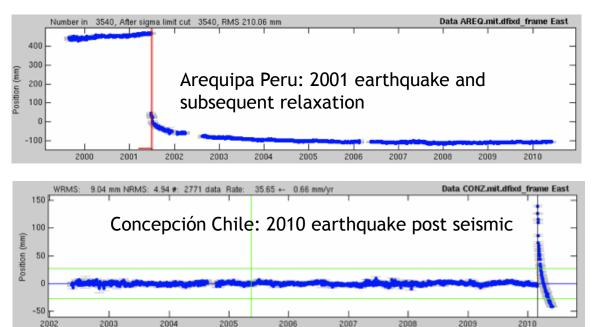


7090 Yarragadee COM vs SLRF2005 From ilrsa



# Avoid large dislocations with long relaxation times

Arequipa and Concepción plots courtesy Tom Herring/MIT









- We have made very significant progress
- We still have many challenges ahead
- We need to put greater care in our data quality through careful station procedures, data scrutiny, and reporting
- We need to use local diagnostics and engineering procedures to examine the data
- We may need better formatted diagnostics from the AWG
- We need to respond promptly to diagnostics from the analysts (data that is corrupted can be wasted)
- Do we have your correct email address?

#### There are great challenges and there are great opportunities