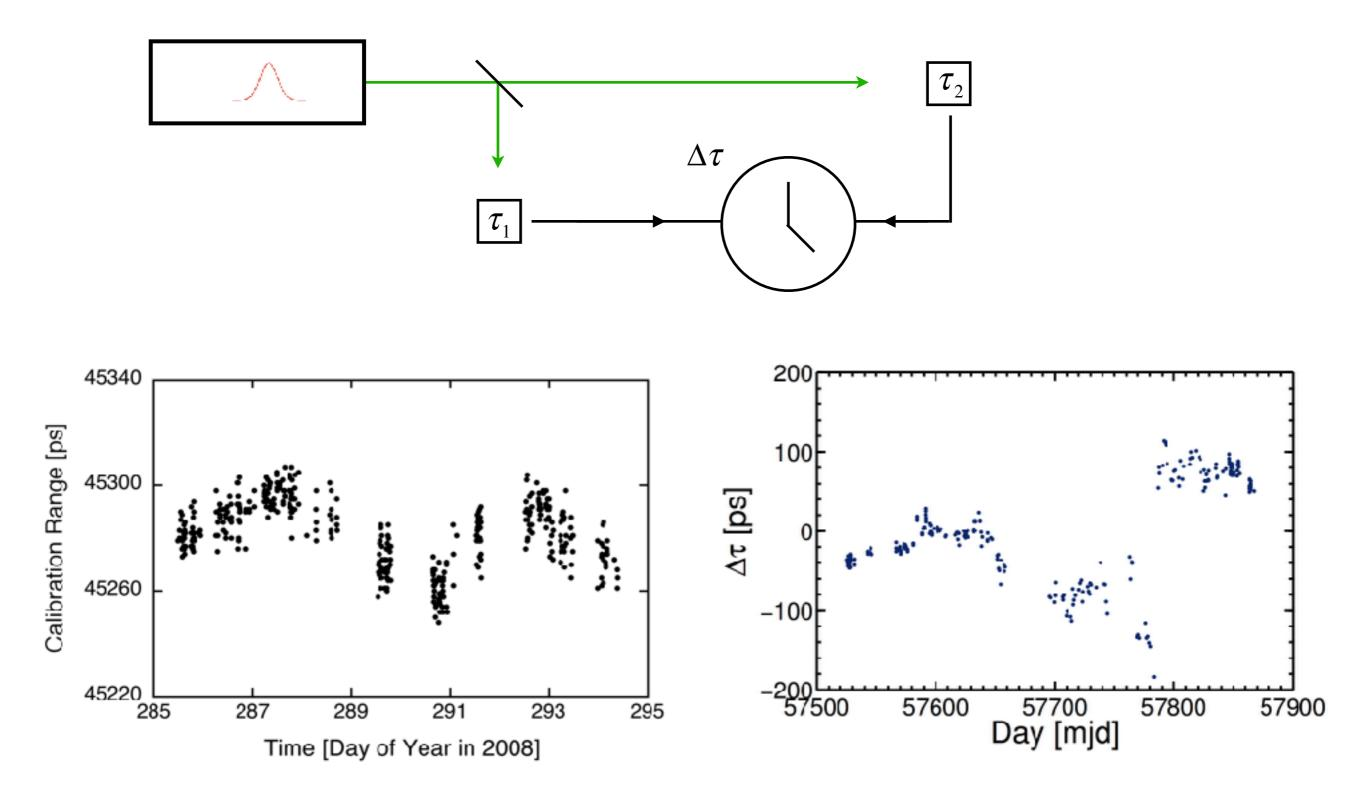
Delay compensated Optical Time and Frequency Distribution for Space Geodesy

U. Schreiber¹, J. Kodet¹, U. Hessels², C. Bürkel²

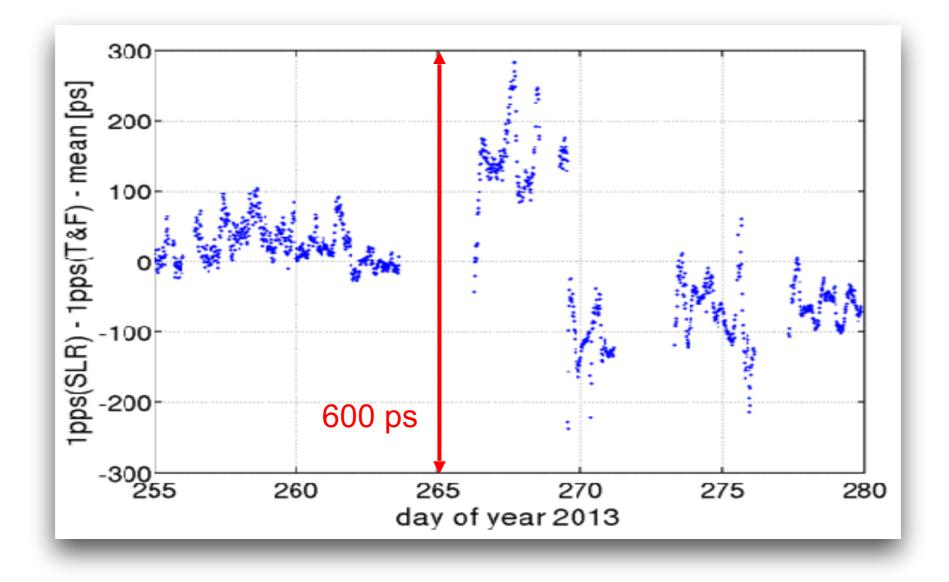
¹ Technische Universität München, GO- Wettzell ² Bundesamt für Kartographie und Geodäsie, GO- Wettzell

In order to achieve a delay compensated time and frequency distribution, we have designed an all optical two-way system, which allows the campus synchronization of a distributed set of geodetic measurement systems in time and frequency with an accuracy of 1 ps. The goal is to make it possible to eventually use time as an observable and not as an adjustment parameter in a non-linear fitting process. With a centralized fs- pulse laser and a star like fiber network it is possible to reference all measurements to the same time scale and to control system biases. This opens the door to accurate closure measurements of system delays within each geodetic measurement technique and from one technique to the next (e.g. from SLR to VLBI).

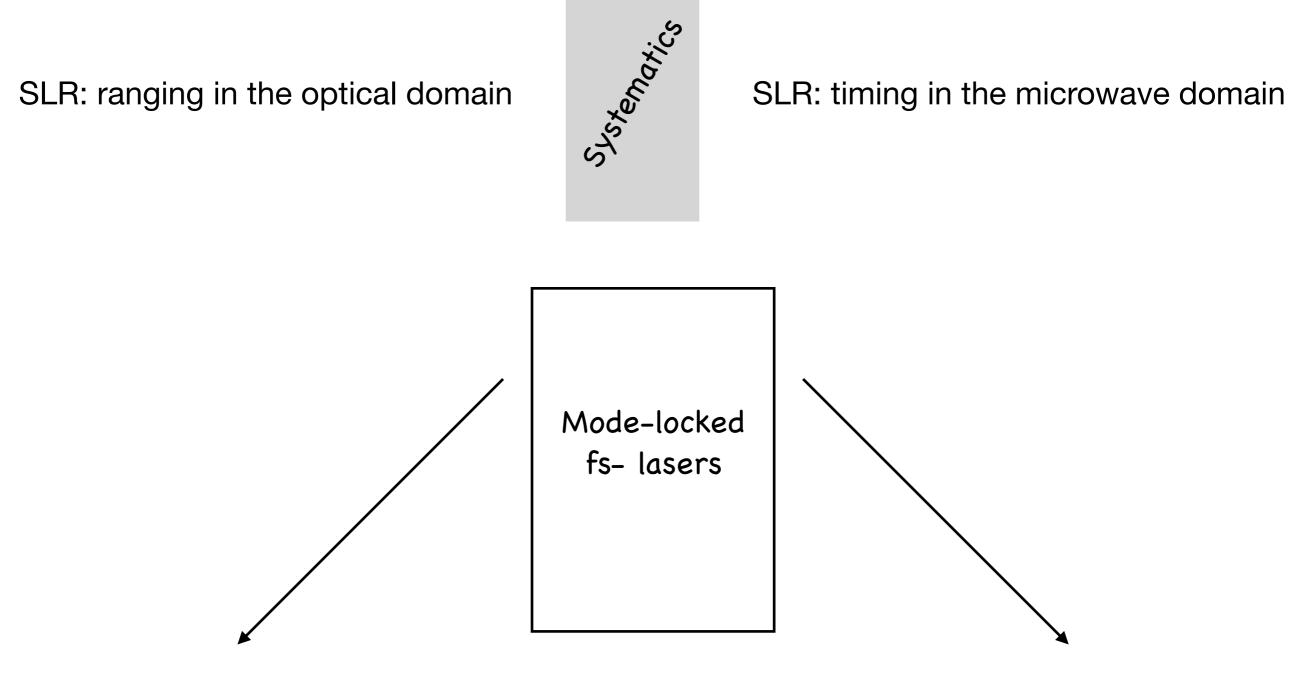
Observation: Variable Delays due to electronics



The distribution of the broadband PPS time signal also shows variability at the level of several hundred ps.



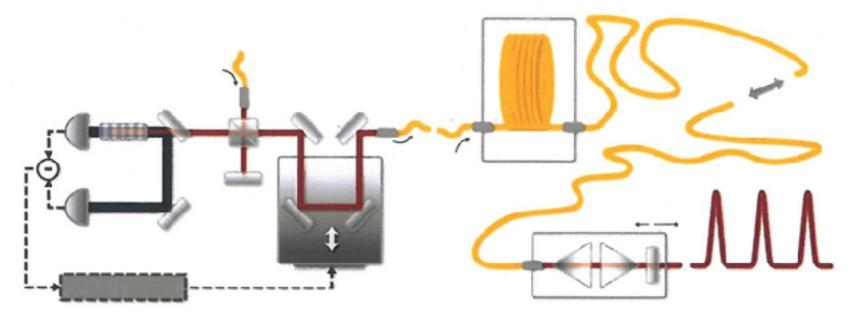
... over a longer period: $\Delta t \leq 5$ ns



ultra-low noise optical pulse trains

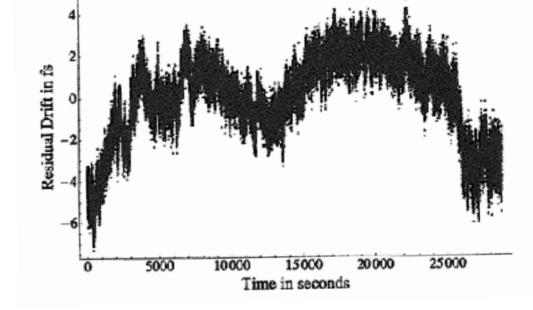
ultra-low noise microwave signals

Two- Way Timing Techniques (local)



Example: FEL in Trieste

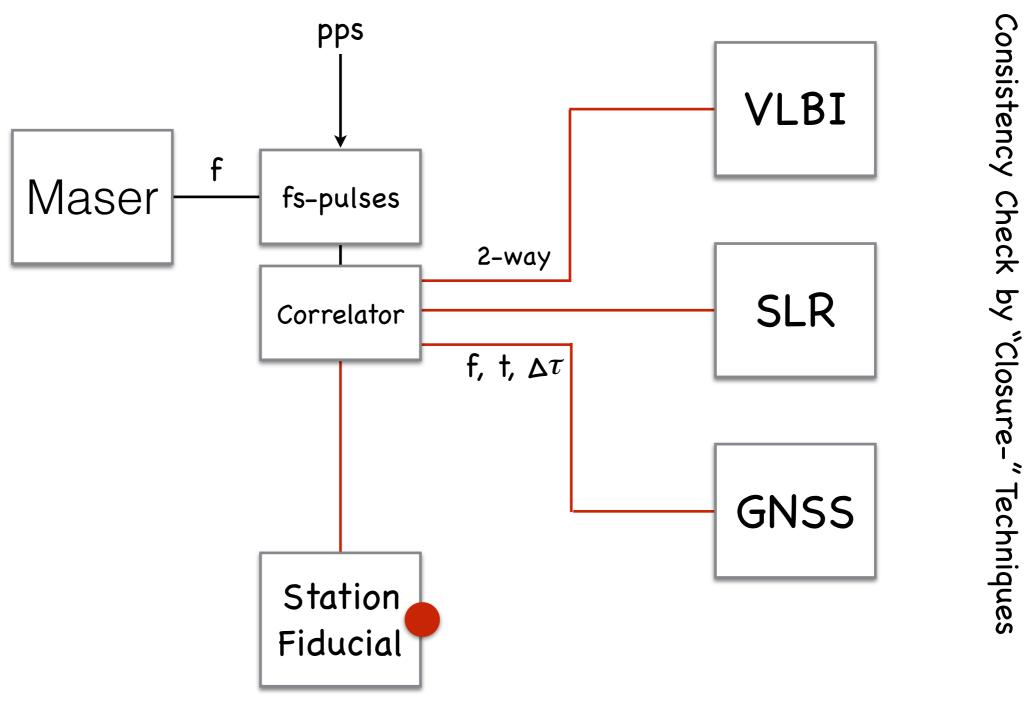
- 2-Way compensation technique only possible in the optical domain
- required broadband signal available from fs-pulse lasers only
- Expected uncertainty < 100 fs: ≈ 5 orders of magnitude gain over current situation
- Consequences for Local Survey: 1 mm = 3 ps



lossless distribution

Interpolator

Geodetic Techniques

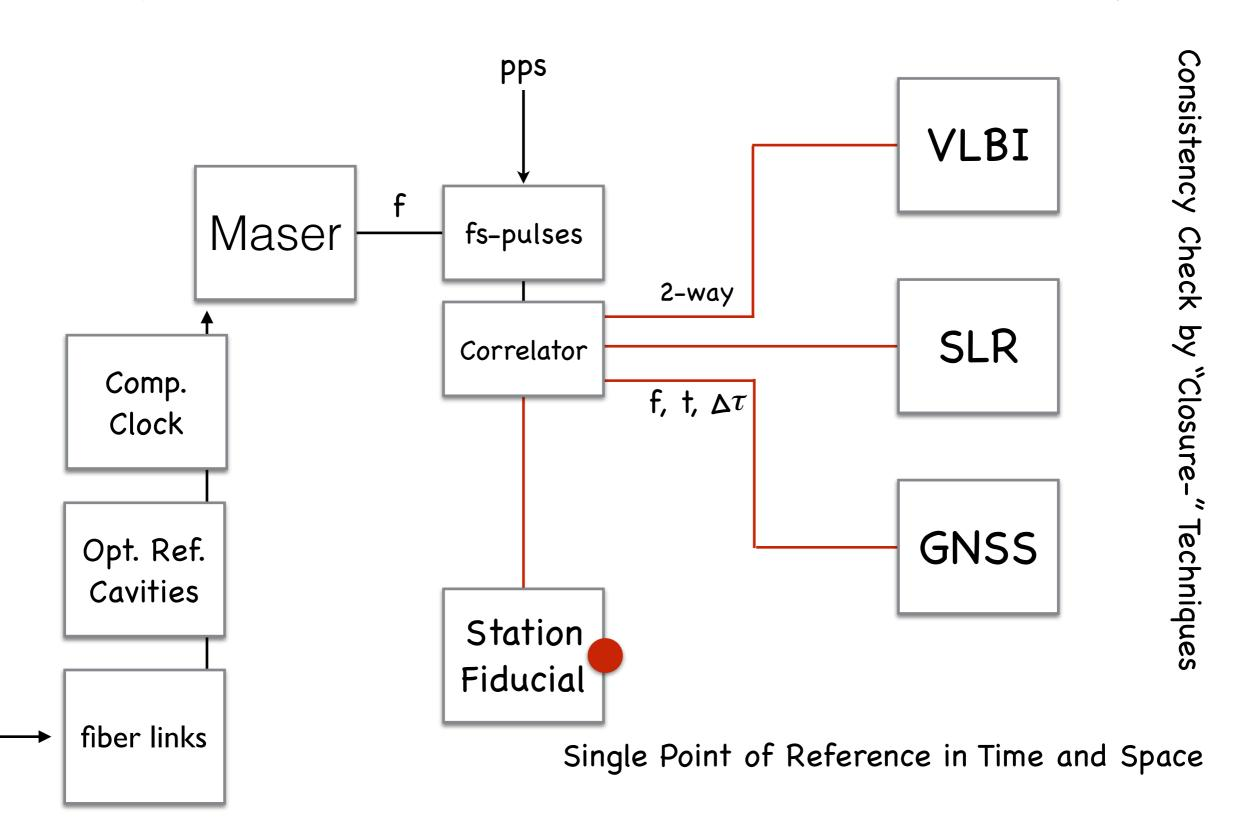


Single Point of Reference in Time and Space

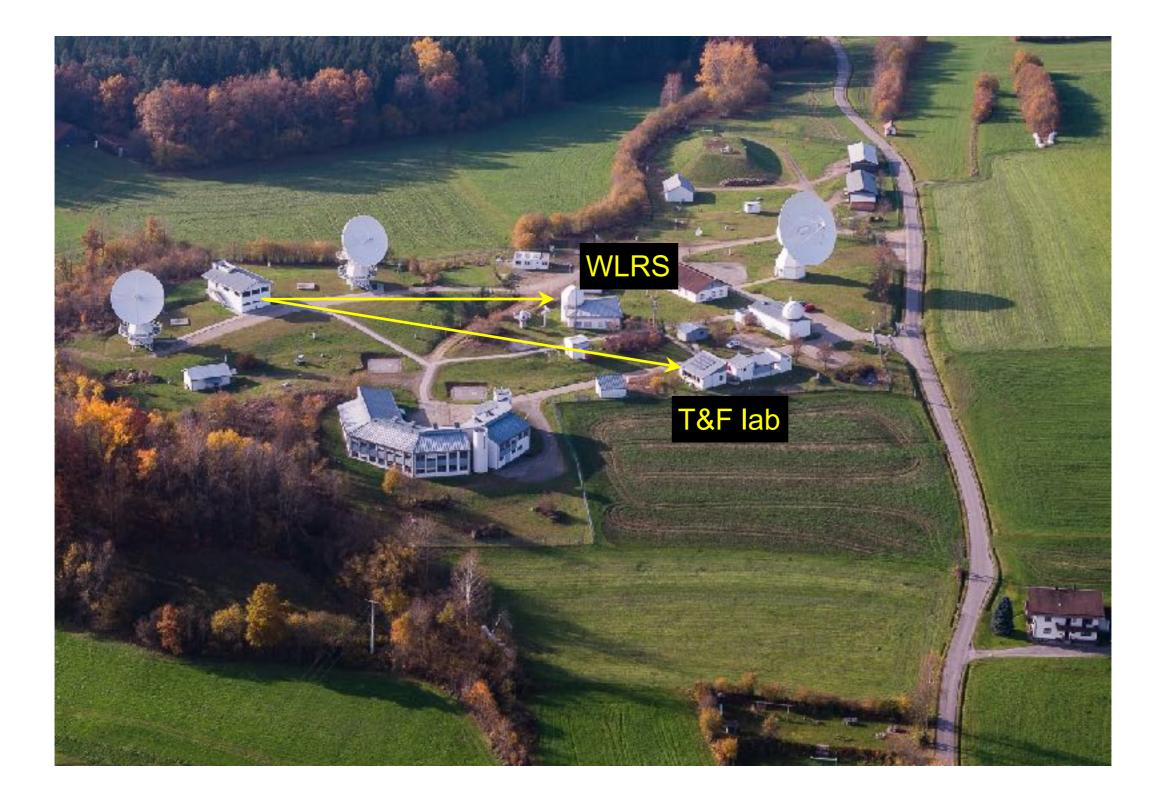
lossless distribution

Interpolator

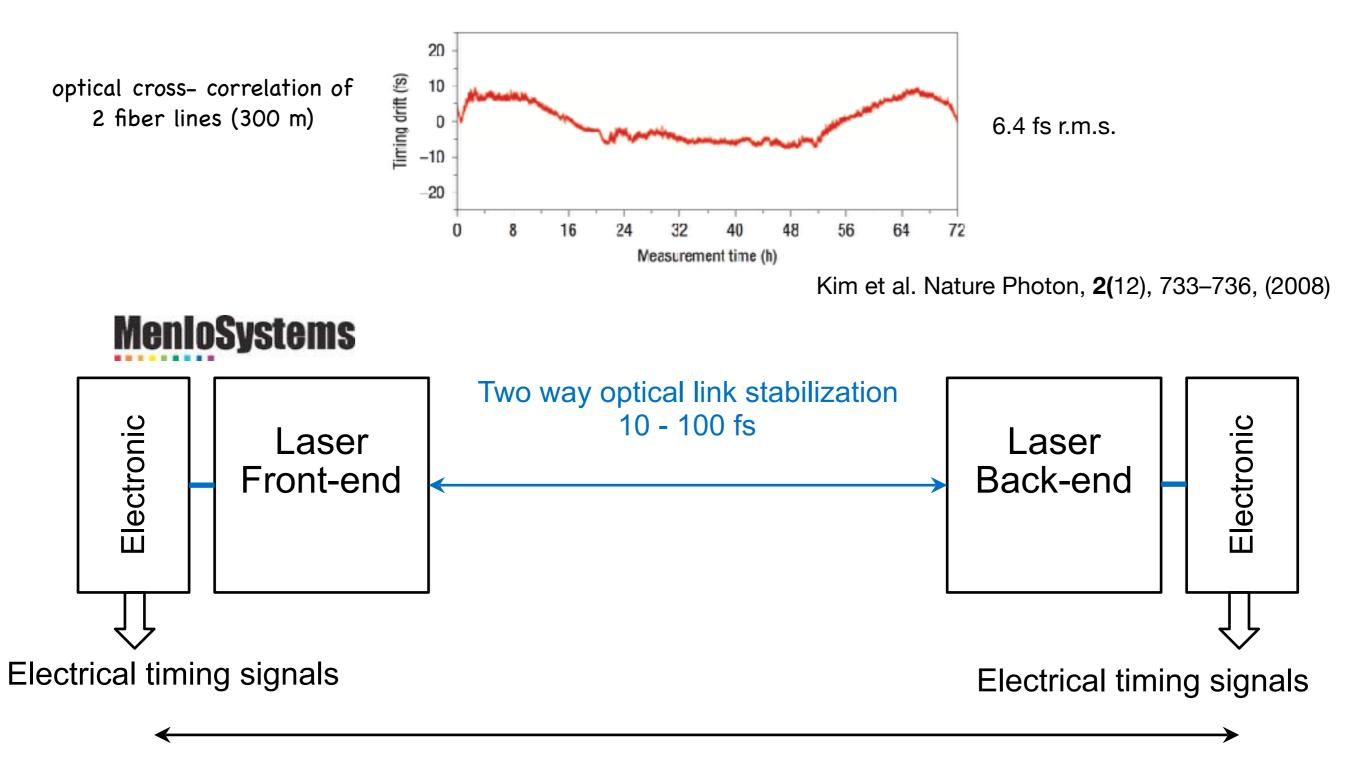
Geodetic Techniques



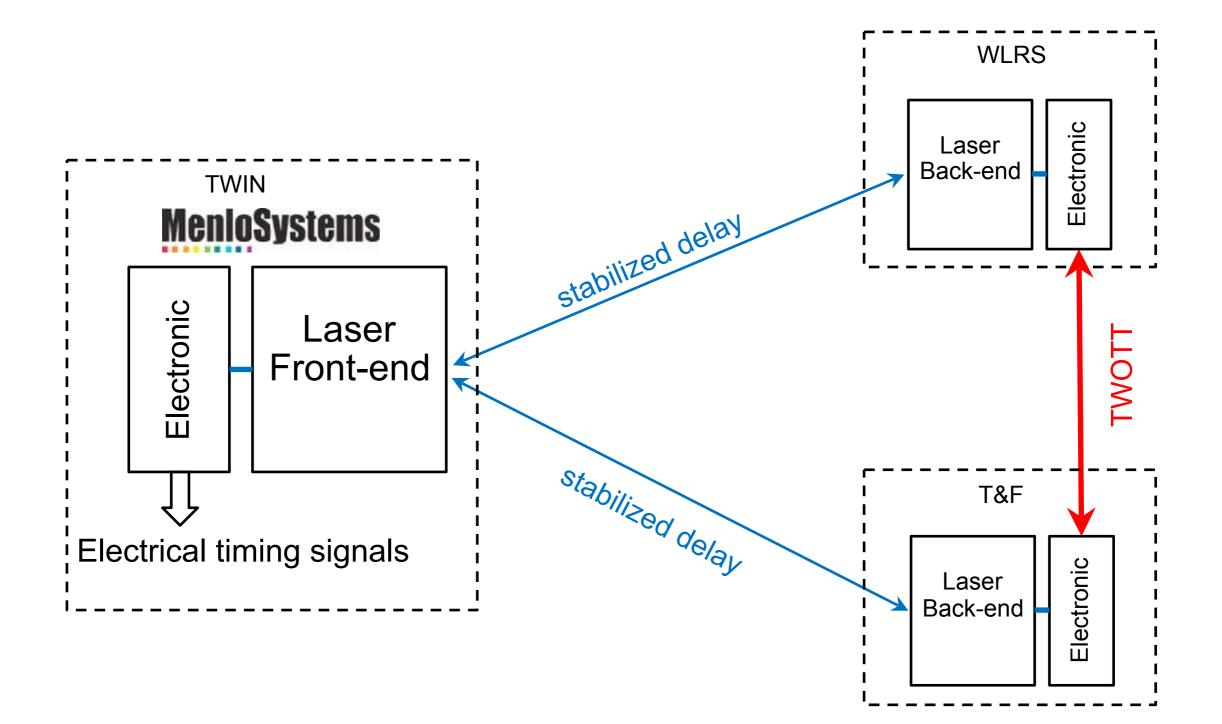
ELT (Time Transfer via ACES)



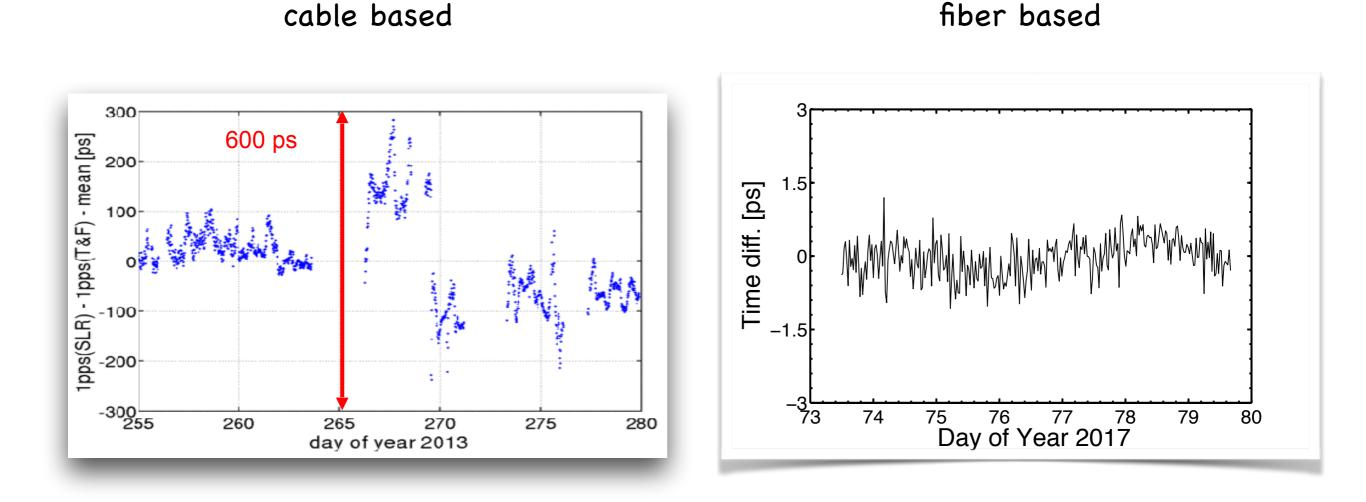
Common Clock for Space Geodetic Techniques



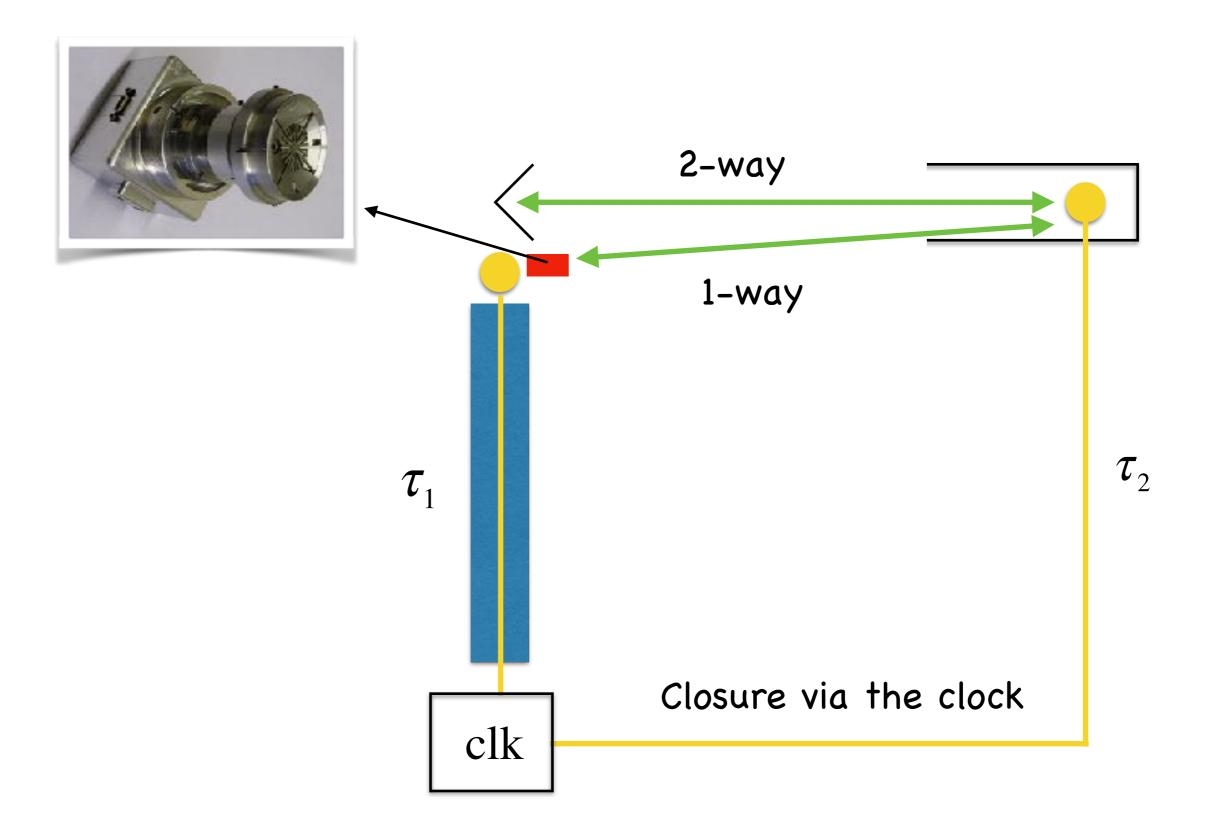
Common Clock for Space Geodetic Techniques

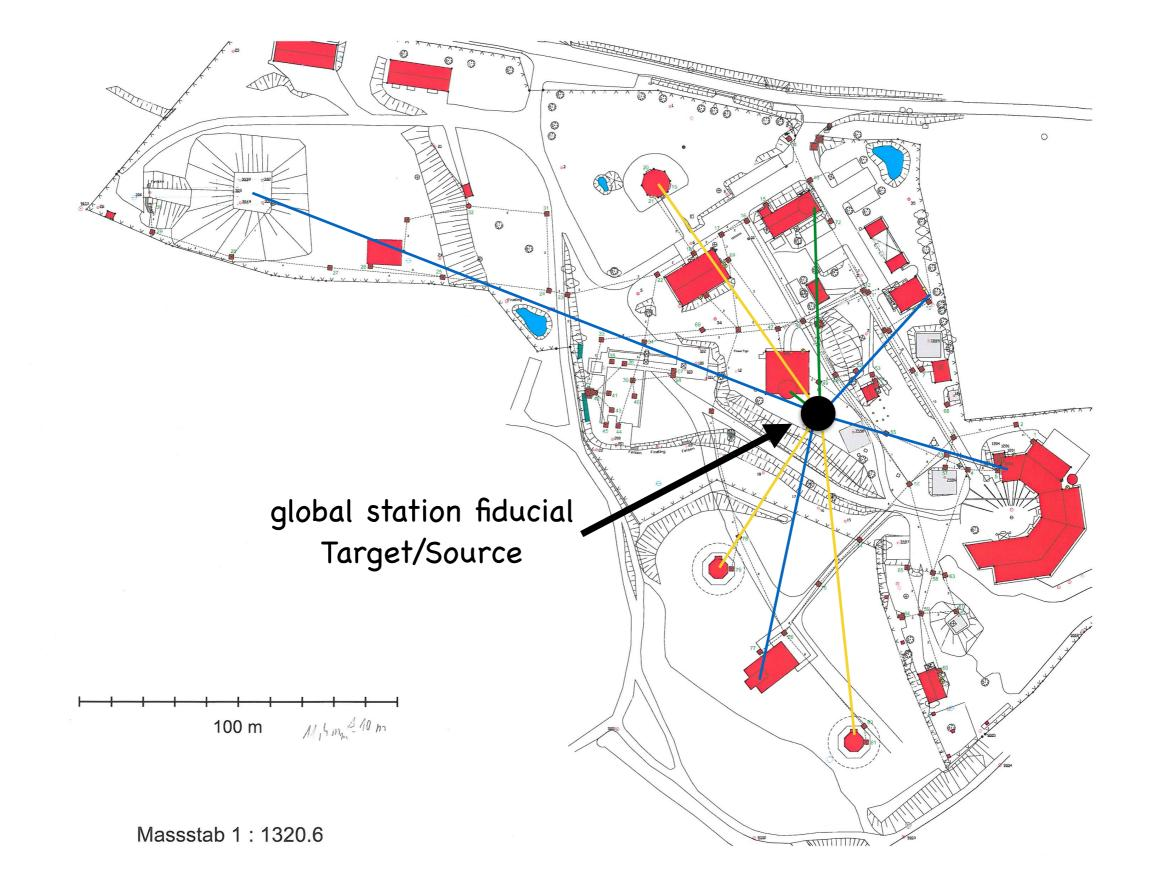


The distribution of the broadband PPS time signal over cable and electronic devices shows variability at the level of several hundred ps – and next to none over a compensated fiber link

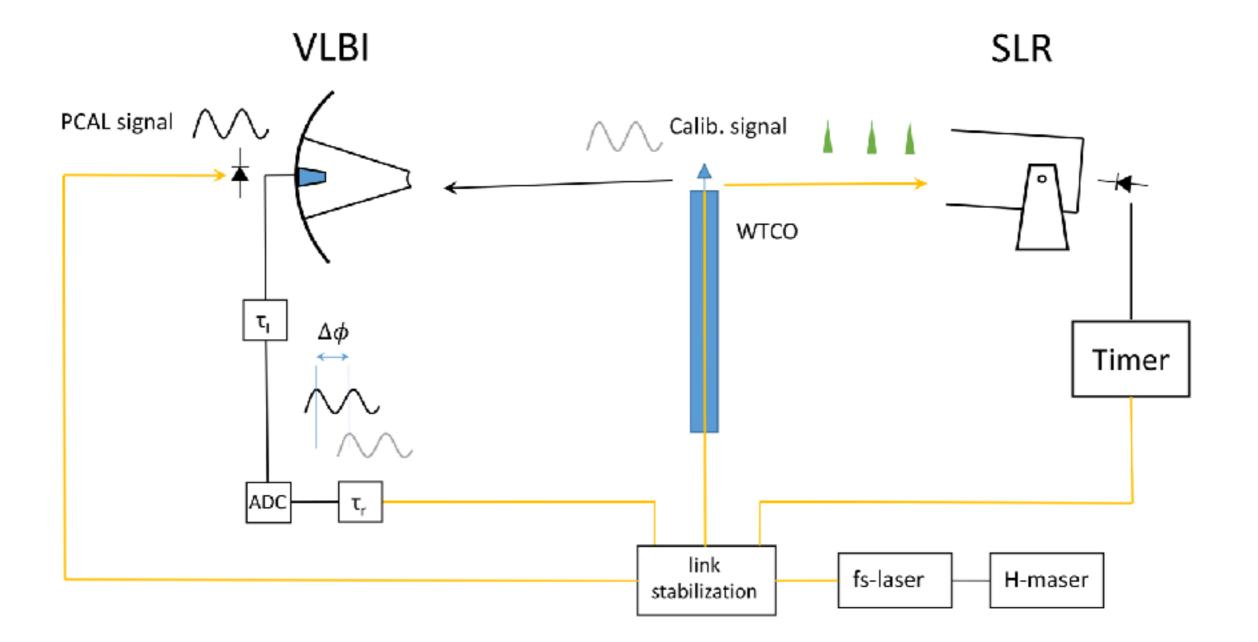


... over a longer period: $\Delta t \leq 5$ ns





Technique independent Closure for Space Geodesy



IAG: Sub-Commision 1.1.

Coordination of Space Geodetic Techniques

WG 1.1.1 Co-location using Clocks and New Sensors

The establishment of accurate local ties of different space geodetic techniques at fundamental geodetic observatories poses a long-standing problem. While geometric ties can be determined at sub-millimeter-level, the relation to physical phase centers of the instruments and temporal stability of such offsets are usually known with significantly lower precision. Novel ways for inter-technique calibration at a geodetic site need to be developed using existing and new sensors and technologies, such as highly accurate time and frequency transfer, ultra-stable clocks, and co-location targets. Complementary to such development the tying of techniques shall be exploited to their limits at the analysis level e.g. to using common clock and troposphere parameters.