



Results from ILRS GNSS Tracking Campaigns







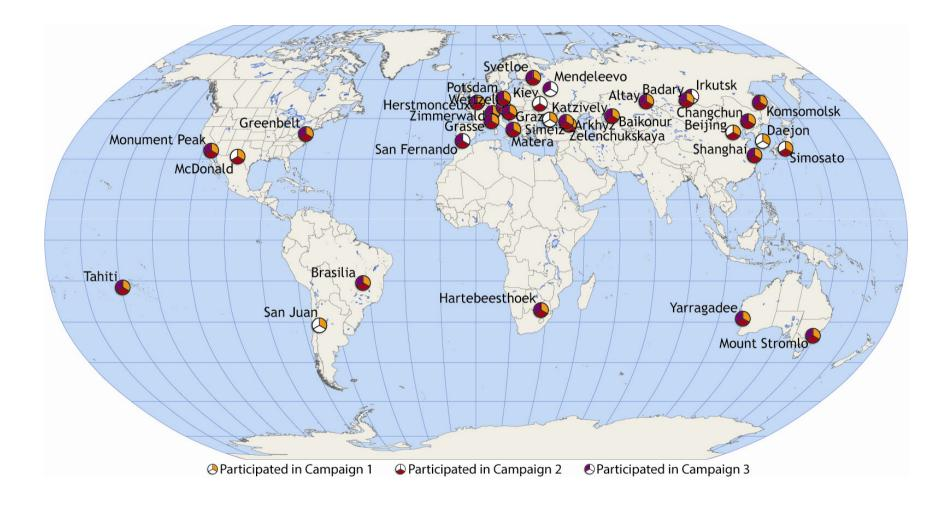
Mike Pearlman Carey Noll Mark Torrence NASA GSFC

2015 ILRS Technical Workshop October 26-30, 2015



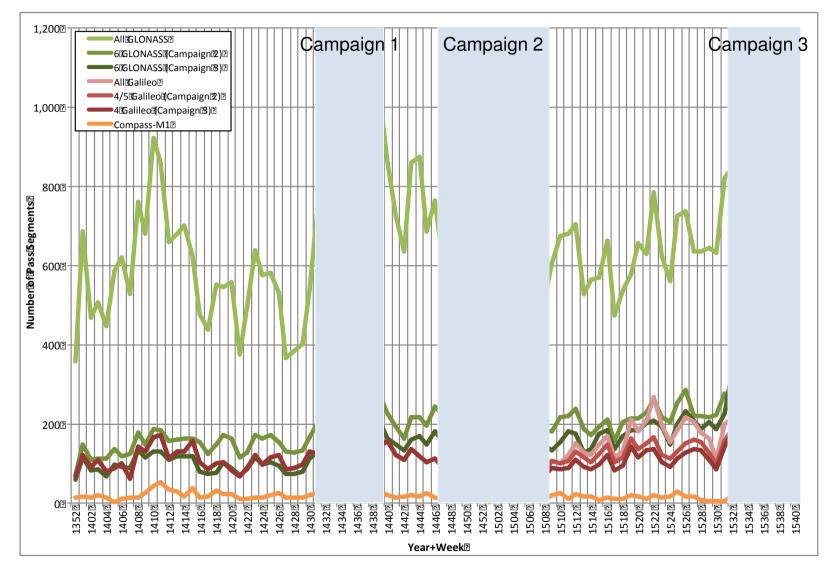
ILRS Network Participation

Campaigns 1, 2, 3





Weekly GNSS Tracking by Campaign Constellation





Campaign 1 Summary

August 01 – September 30, 2014 (2 months/8 weeks/61 days)

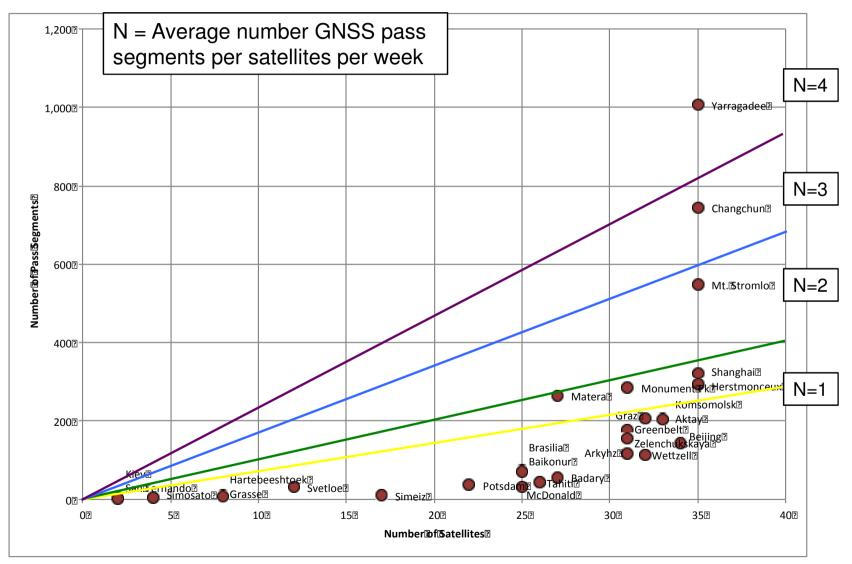
- Instructions:
 - Track all GNSS satellites on current ILRS priority list (18 satellites); can track more if able (total of 33 satellites available, 24 GLONASS/5 Galileo/4 Beidou)
 - Acquire three sets of two normal points distributed over that transit of each satellite; normal point includes 1000 FR points or last 5 minutes, whichever is shorter; no need to obtain more than 1000 FR points
 - Cycle through all of the GNSS satellites (GLONASS, Galileo, and Beidou); and track the full cycle at least three times per week
 - Attempt some daytime passes if conditions are favorable

- Conclusions:
 - Number of stations tracked all of the satellites
 - Few stations tracked a thousand or more pass segments and a few thousand normal points
 - Several stations averaged 2 4 passes a week on all of the satellites
 - Largest data yield was achieved by the Yarragadee site
 - Increased GNSS tracking did not appear to noticeably reduce LAGEOS and LEO data yield
 - Few stations got more than one segment per pass
 - Small amount of data in daylight



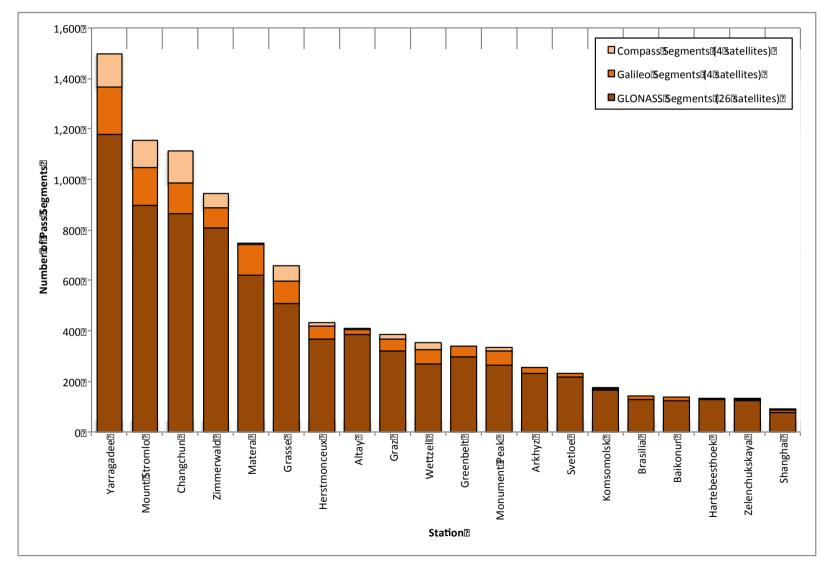
Campaign 1

August 01 – September 30, 2014 (2 months/8 weeks/61 days)





Campaign 1 August 01 – September 30, 2014 (2 months/8 weeks/61 days)





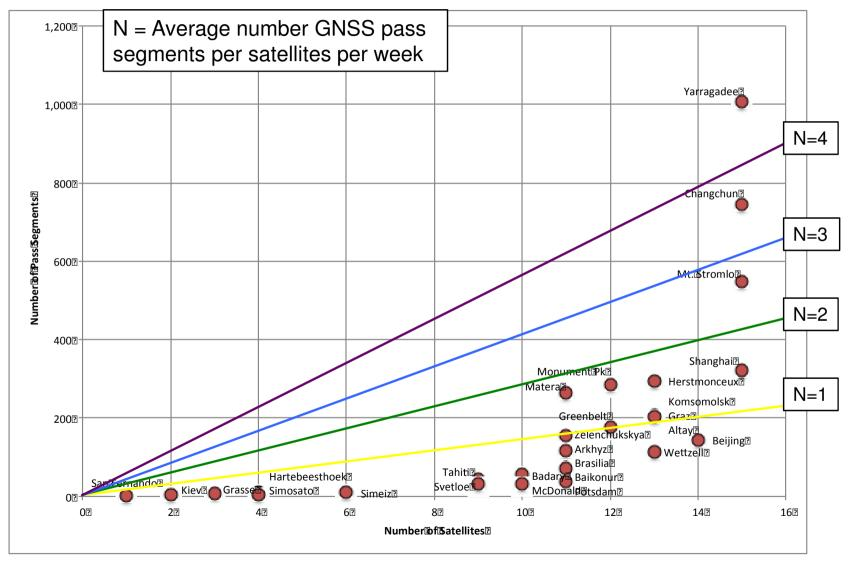
Campaign 2 Summary

November 22, 2014 – February 28, 2015 (3 months/14 weeks/99 days)

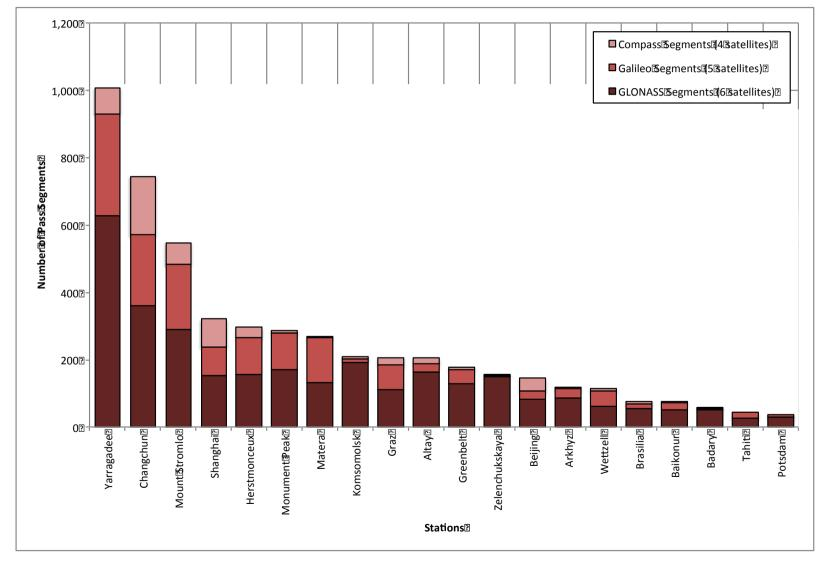
- Instructions:
 - Track six GLONASS only:
 GLONASS-123, -125, -129, -130, 131, and -132 (first priority)
 - Track Beidou and Galileo as second priority
 - Tracking remaining GLONASS satellites as third priority
 - At minimum, stations obtain three segments along each pass, with three NPTs in each segment
 - Include daylight data, even if it is just a a couple of hours after sunrise and a couple of hours before sunset

- Conclusions:
 - Some stations obtained 2 and 3 segments and daylight data on some passes
 - Need more sectors covered for the six higher priority GLONASS satellites and Galileo and M class Compass satellites. More important to get 2 and 3 sectors of data in the higher priority GLONASS satellites than to track the lower priority GLONASS satellites
 - Need more data in daylight, or at least around sunrise and sunset



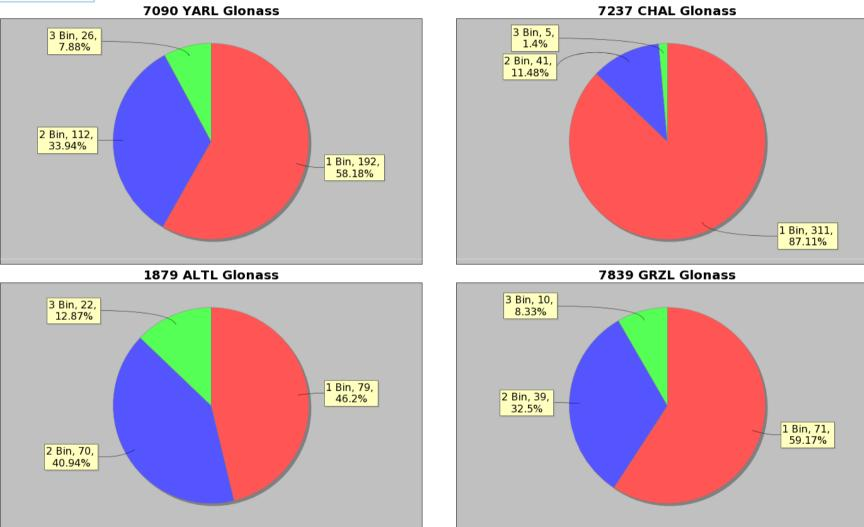








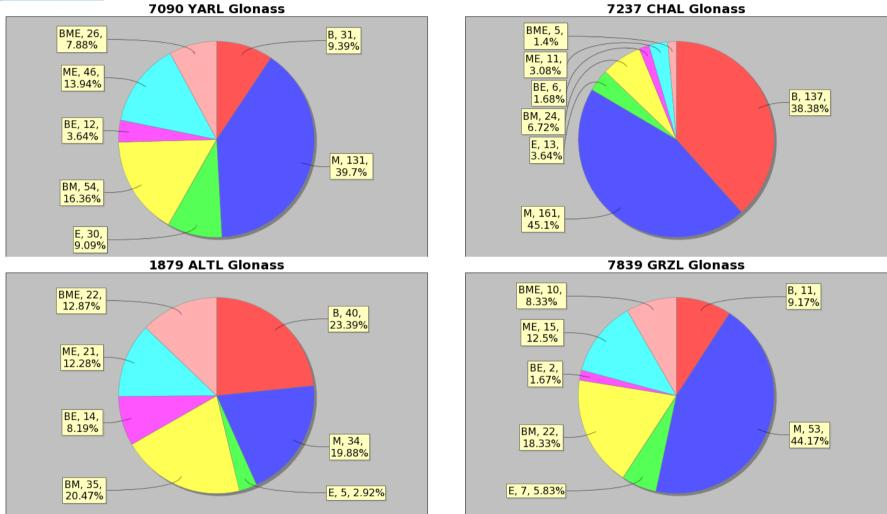
Campaign 2: Pass Distribution Analysis



Percentage of the passes tracked that included one, two, and three segments for GLONASS.



Campaign 2: Pass Distribution Analysis



Percentage of the pass segments distributed within pass (B-beginning, M-middle, E-end)

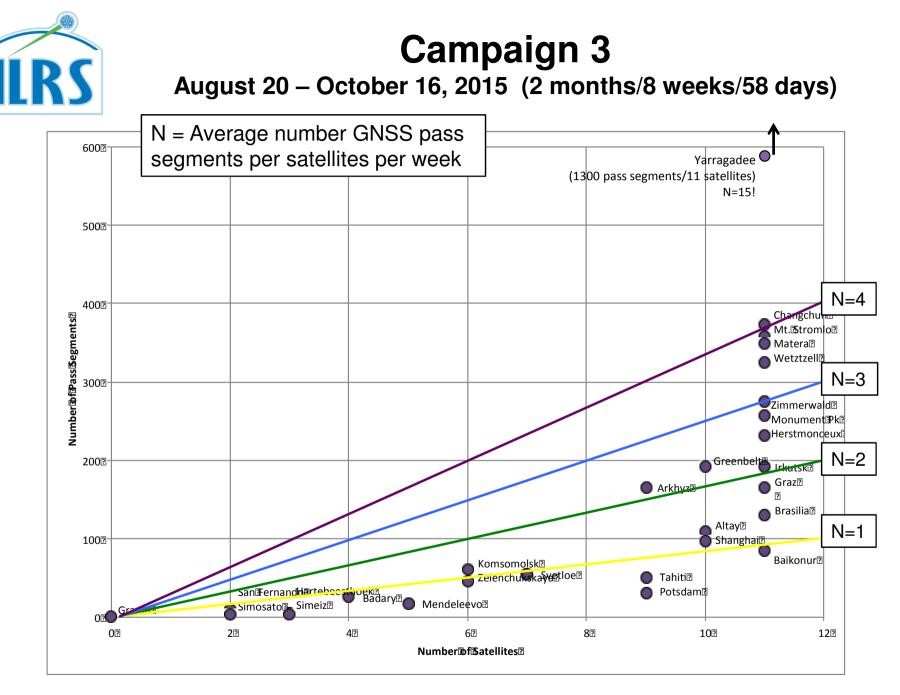


Campaign 3 Summary

August 20 – October 16, 2015 (2 months/8 weeks/58 days)

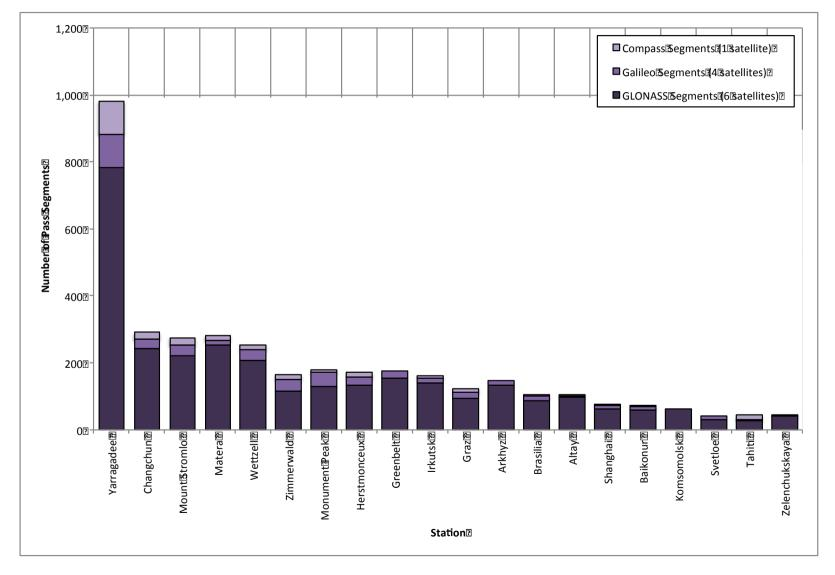
- Instructions:
 - Track six GLONASS only: GLONASS-123, 125, -128, -129, -133, and -134 (first priority)
 - Track Compass-M3 and Galileo-101, -102, -103, and -104 (second priority)
 - Tracking remaining GLONASS satellites as third priority but less important
 - Obtain nine NPTs over the pass;
 - 3 during the ascending or early region of the pass
 - 3 in the central region of the pass
 - 3 in the descending or late region of the pass
 - NPTs in each region may be taken together of separately whichever is better for your operation
 - Obtain more daylight ranging even if it is around sunrise and sunset

- Conclusions:
 - TBD, but
 - High data yields can be expected when conditions are very good
 - Need more data in daylight, or at least around sunrise and sunset
 - May have same issues as with previous campaigns



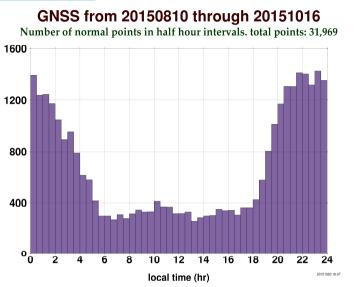


Campaign 3 August 20 – October 16, 2015 (2 months/8 weeks/58 days)





Tracking: Campaign vs. No Campaign

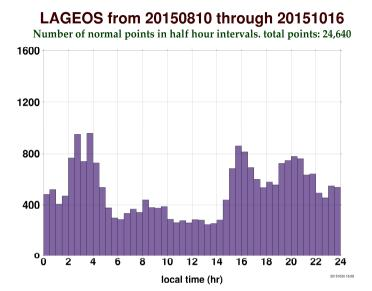


GNSS from 20141001 through 20141127 Number of normal points in half hour intervals. total points: 19,004 1600 1200 800 400 0 ÷ 2 6 8 10 12 14 16 18 20 22 24 2015102012-0 local time (hr)

Non GNSS Campaign period

GNSS Campaign 3

It appears that a GNSS campaign yields more data for both GNSS and LAGEOS. This trend is consistent for all three GNSS campaigns.



LAGEOS from 20141001 through 20141127

Number of normal points in half hour intervals. total points: 15,729

